Current Research in Agricultural Sciences

2020 Vol. 7, No. 1, pp. 6-14. ISSN(e): 2312-6418 ISSN(p): 2313-3716 DOI: 10.18488/journal.68.2020.71.6.14 © 2020 Conscientia Beam. All Rights Reserved.



PENMAN AND THORNWAIT EOUATIONS FOR ESTIMATING **REFERENCE EVAPOTRANSPIRATION UNDER SEMI-ARID ENVIRONMENT**

问 Muhammad	'Department of Agricultural Engineering, Faculty of Agricultural Sciences	0			
Hafeez ¹⁺	and Technology, Bahauddin Zakariya University, Multan, Pakistan.	1			
Allah Bakhsh²	¹ Email: <u>mh9589041@gmail.com</u> Tel: +92-3346727430 ²³ Department of Botany, Ghazi University, Dera Ghazi Khan, Pakistan.				
Abdul Basit ³	^e Email: <u>abgulshan12@gmail.com</u> Tel: +92-3326205809				
Zia Ahmad Chattha⁴	³ Email: <u>abgulshan39@gmail.com</u> Tel: +92-3496310799	(+ Correspon			
Alamgir Akhtar Khan⁵	⁴ Faculty of Agricultural Engineering, University of Agriculture, Faisalabad, Pakistan.				
Muhammad Adnan	гакізши. ^s Email: <u>zac143uaf@yahoo.com</u> Tel: +92- 3226649749				
Majeed [®] Fatima Tahira ⁷	Department of Agricultural Engineering, MNSUA, Multan, Pakistan.				
i utilitu Tullitu	⁴ Email: <u>alamgirakhtar@hotmail.com</u> Tel: +92-3077899220 ^e University of Waikato, New Zealand.				
	Email: madan376@gmail.com				
	⁷ Department of Mathematics, Institute of Southern Punjab, Multan,				

'Email: fatimatahira792@gmail.com Tel: +92-3419624712

Pakistan.

Article History

Received: 17 January 2020 Revised: 19 February 2020 Accepted: 24 March 2020 Published: 22 April 2020

Keywords

Penman Thornwait Penman-Monteith Reference evapotranspiration Semi-arid Environment.

The estimation of reference evapotranspiration (ETo) is required for effective development and management of agriculture water systems. In order to define the most accurate method to estimate ETo in semi-arid climatic environment of Faisalabad, Lahore and Peshawar. Penman and Thornwait ETo methods are compared with standard Penman-Monteith (PM) ETo method. The statistical results show that Penman ETo method overestimates PM ETo method in all the semi-arid climatic regions of Faisalabad, Lahore and Peshawar by 34.91%, 39.51% and 30.75%, respectively. The R2 were 0.98, 0.98 and 0.99 at Faisalabad, Lahore and Peshawar weather stations, respectively. The RMSE were 2.47 mm/day, 2.64 mm/day and 2.19 mm/day at Faisalabad, Lahore and Peshawar weather station, respectively. The MBE of -2.41 mm/day, -2.58 mm/day and -2.13 mm/day were noted at Faisalabad, Lahore and Peshawar weather stations, respectively. The statistical result of Thornwait (Th) ETo method as compared with PM ETo method indicates underestimation of ETo in winter season and overestimation of ETo in summer season by 13.81%, 22.43% and 14.54% at Faisalabad, Lahore and Peshawar stations, respectively. The R2 of 0.92, 0.89 and 0.95 were noted at Faisalabad, Lahore and Peshawar weather stations, respectively. The RMSE were 2.14 mm/day, 2.36 mm/day and 1.16 mm/day at Faisalabad, Lahore and Peshawar weather stations, respectively. The MBE were -0.68 mm/day, -1.12 mm/day and 0.61 mm/day at Faisalabad, Lahore and Peshawar weather stations, respectively. Overall, Thornwait method gave better estimation of ETo than Penman ETo method at all the weather stations.

ABSTRACT

Contribution/Originality: The main objective of this research is to compare the performance of Penman and Thornwait ETo methods against standard PM ETo method under semi-arid climatic conditions of Lahore, Faisalabad and Peshawar, Pakistan.



1. INTRODUCTION

Pakistan lies in arid to semi-arid region where average annual rainfall is 254 to 356 mm against a potential demand (of water for maximum crop production) of 1778 mm. This gap between the demands and supplies is met through applying irrigation. Moreover, the country is facing threat of rapidly increasing population with the annual growth rate of 2.05 percent. It has been observed that water availability for agriculture is expected to decline globally to 62 percent by 2020 as was available (72%) in 1995 and from 87% to 73% in developing countries [1]. Reference evapotranspiration (ETo) is one of the most significant factor to design and manage water reservoirs [2] scheme of irrigation structures [3] effective irrigation management [4] and hydrological and meteorological investigations [5]. Types of crop and land use affect the evapotranspiration process [6]. The most accurate ETo method for the estimation of ETo is lysimeter [7, 8]. Since lysimeters manufacturing is very expenses, experimental ETo methods are generally applied to estimate ETo. Numerous researchers have argued that Penmen–Monteith (PM) ETo method can be applied as a reference ETo method as compared to the other experimental ETo methods [9-12]. The PM ETo method requires large number of weather parameters i-e air temperature, humidity, solar radiation, wind speed etc. But, availability of these weather parameters is not accessible at all the weather stations of the world especially in developing country like Pakistan.

Therefore, it appears reasonably to substitute it by other ETo methods which require small number of weather parameters [13]. The accuracy of a particular ETo method depends greatly on the climatic situations of the research area [14]. For humid subtropical weather climatic conditions PM ETo method is commonly suggested [15, 16].

Many researchers including [17-20] revealed that temperature and radiation dependent ETo methods lean towards the highest and pan-coefficient dependent ETo methods give lowest ETo values. It is concluded that in dry and semi-dry climatic conditions solar radiation-dependent ETo methods give poor results [21].

However, application of regionally modified radiation-dependent ETo methods can give more accurate results than air temperature dependent ETo methods and even complex ETo methods [22, 23]. As the accuracy of estimated values of ETo by different ETo methods is significant for water resources design and management, proper irrigation timing, control and agricultural efficiency; it has given rise to many researchers that were carried out in various regions of the globe to determine the most accurate ETo method which is appropriate for estimation of ETo in such regions [24]. A study is carried out to compare the various ETo methods including Turc [25] Blaney and Criddle [26], Haith and Shoemaker [27], Thornthwaite [28] and Priestley and Taylor [29] ETo methods against standard Penman-Monteith [30] ETo method for the estimation of ETo by applying weather parameters of 12 various weather stations. The results of the study indicated that the Turc and PM ETo methods showed the most accurate results [31].

Another research is conducted to evaluate the accuracy of 9 ETo methods against PM ETo method to estimate ETo. The conclusion of research showed that the Blaney-Criddle (BC) Eto method indicated the most accurate ETo estimation and the Thornthwaite ETo method indicated the poor results of ETo estimation [32]. The main objective of this research is to compare the performance of Penman and Thornwait ETo methods against standard PM ETo method under semi-arid climatic conditions of Lahore, Faisalabad and Peshawar, Pakistan.

2. MATERIALS AND METHODS

2.1. Geographical Area and Weather Data Set

The mean monthly weather data of three weather stations of semi-arid regions (Lahore, Faisalabad and Peshawar) is used to estimate reference evapotranspiration (ETo) by Penman and Thornwait ETo methods. The GPS (Global Positioning system) coordinates of Lahore are 31.33° N and 74.20° E and height of 214 m from the ocean. Lahore sorts semi-dry climatic conditions. The GPS (Global Positioning System) coordinates of Faisalabad are 31.26° N and 73.08° E and elevation of 185.6 meters. The weather of Faisalabad sorts semi-arid climatic

Current Research in Agricultural Sciences, 2020, 7(1): 6-14

conditions with very warm and moist midsummers and arid cold wintertime. The GPS (Global Positioning System) coordinates of Peshawar are 34.02°'N, 71.56° E and elevation of 327 m from the sea. It has warm semi-arid weather conditions with very thirsty summers and slight winters-time. The mean monthly weather data period, climate conditions and Global Positioning System (GPS) of weather stations used in the study are given in Table 1.

Table-1. Global Positioning System and climate of weather stations of study regions.						
Station	Latitude	Longitude	Elevation (m)	Data Period	Climate	
Lahore	31.33° N	74.20° E	214.0	2000-2009	hot semi-arid	
Faisalabad	31.26° N	73.08° E	185.6	2001-2010	hot semi-arid	
Peshawar	34.02° N	71.56° E	327.0	2000-2007	hot semi-arid	

Table-1. Global Positioning System and climate of weather stations of study regions.

2.2. Methods for Estimation of ETo

2.2.1. Penman-Monteith (PM) ETo Method

In this research paper, the Penman-Monteith (PM) ETo method [30] is recommended as the reference ETo method for estimation ETo. The accuracy of this ETo method has been proved by many researcher under various weather conditions [33-35]. The Penman-Monteith (PM) ETo method presented by Allen, et al. [30] is given as:

$$\mathbf{ETo} = \frac{0.408 \, (\mathbf{R_n} - \mathbf{G}) + 900 \, \gamma \left(\frac{\mathbf{U_2}}{\mathbf{T} + 273}\right) \mathbf{e_s} - \mathbf{e_a}}{\Delta + \gamma \, (\mathbf{1} + \mathbf{0.34U_2})} \tag{1}$$

Where, ETo is reference crop evapotranspiration (mm/day); Δ is slope of the saturation vapor pressure function (kPa (°C) ⁻¹); Rn is net solar radiations (MJ m⁻² day⁻¹); G is earth heat flux thickness (MJ m⁻² day⁻¹); T is average atmospheric temperature (°C); U₂ is the mean 24-hour air velocity at 2m elevation (ms⁻¹); (e_s-e_a) is the vapor pressure deficit (kPa); and γ is psychometric constant (kPa (°C)⁻¹) The estimation of all weather data essential for Equation 1 for estimation of ETo followed the method of Allen, et al. [30].

2.3. Thornthwaite Method

The Thornthwaite ETo method had been developed in 1948 by Thornthwaite [28]. This ETo method is given as:

$$\mathbf{ETo} = \mathbf{ET}_{\mathbf{gr}} \left(\frac{\mathbf{N}}{\mathbf{12}} \right) \left(\frac{\mathbf{d}_{\mathbf{m}}}{\mathbf{30}} \right) \tag{2}$$

$$\mathbf{ET}_{\mathbf{gr}} = \mathbf{16} \left(\frac{\mathbf{10} \ \mathbf{T}_{\mathbf{m}}}{\mathbf{I}}\right)^{\alpha} \tag{3}$$

$$I = \sum_{i=1}^{12} {\binom{T_m}{5}}^{1.154}$$
(4)

Where, N is the maximum number of sunny hours in function of the month latitude; d_m is the number of day per month; ET_{gr} is the gross evapotranspiration; T_m is the mean temperature (°C); I is the monthly heat index in Equations 2,3,4 and 5.

$$\alpha = 0.49239 + 1792 \times 10^{-5} I - 771 \times 10^{-7} I^2 + 675 \times 10^{-9} I^3$$
 (5)

2.4. Penman Method

The Penman [36] ETo method is given as:

$$\mathbf{ETo} = \frac{\frac{\Delta}{\Delta + \gamma} (\mathbf{R_n} - \mathbf{G}) + \frac{\gamma}{\Delta + \gamma} \mathbf{6.43} ((\mathbf{1} + \mathbf{0.53} \mathbf{u}_2 (\mathbf{e_s} - \mathbf{e_a}))}{\lambda}$$
(6)

Where, ETo is the reference evapotranspiration (mm/day); Δ is slope of the saturation vapor pressure function (kPa (°C) ⁻¹); Rn is net solar radiations (MJ m⁻² day⁻¹); G is earth heat flux thickness (MJ m⁻² day⁻¹); u₂ is the mean 24-hour air velocity at 2m elevation (ms⁻¹); (e_s-e_a) is the vapor pressure deficit (kPa); γ is psychometric constant (kPa (°C)⁻¹) and λ is the latent heat of vaporization in MJ kg⁻¹ (λ = 2.45 MJ kg⁻¹ at a temperature of 20 °C) in Equation 6.

2.5. Evaluation Criteria

In this study, the root mean square error (RMSE) (7), percentage error of estimate (PE) (8), mean bias error (MBE) (9) and coefficient of determination (R2) (10) are used for the evaluation of the ETo methods. The RMSE, PE, MBE and R^2 are defined as:

$$\mathbf{RMSE} = \sqrt{\frac{\sum_{i=1}^{n} (P_{i} - \mathbf{0}_{i})^{2}}{n}}$$
(7)

$$\% \mathbf{PE} = \begin{bmatrix} \frac{\mathbf{P} - \mathbf{0}}{\mathbf{0}} \end{bmatrix} \times \mathbf{100}$$
(8)

$$\mathbf{MBE} = \frac{\sum_{i=1}^{n} (\mathbf{P}_i - \mathbf{0}_i)}{\mathbf{n}} \tag{9}$$

$$\mathbf{R}^{2} = \frac{\left[\sum_{i=1}^{n} (\mathbf{P}_{i} - \mathbf{F}) (\mathbf{0}_{i} - \mathbf{0})\right]^{2}}{\sum_{i=1}^{n} (\mathbf{P}_{i} - \mathbf{F})^{2} \sum_{i}^{n} (\mathbf{0}_{i} - \mathbf{0})^{2}}$$
(10)

Where, Pi are the projected values and Oi are observed values. \overline{P} is the mean of Pi and \overline{O} is the mean of Oi, and n is the whole number of values.

3. RESULTS AND DISCUSSION

The Penman ETo method and Thornwait ETo method that are temperature dependent ETo methods are compared with standard Penman-Monteith ETo method in different semi-arid climatic regions of Lahore, Faisalabad and Peshawar. According to the statistical analysis applied between Penman and PM ETo methods, the Penman ETo method indicated overestimation of ETo by 34.91% at Faisalabad weather station as concluded by Djaman, et al. [37] as shown in Figure 1 (a) and Table 2. The difference of variation between Penman and PM ETo methods has coefficient of determination (R²) of 0.98 with root mean square error (RMSE) of 2.47 mm/day and mean bias error (MBE) of -2.41 mm/day at Faisalabad weather station. The statistical results between Thornwait ETo method and PM ETo method and PM ETo method show that the Thornwait ETo method indicated underestimation in winter and overestimation in summer by 13.81% at Faisalabad station as concluded by Pereira and Pruitt [38]; Trajkovic, et al. [39] as shown in 1 (b) and Table 2. The difference of variation between Thornwait ETo method and PM ETo method has coefficient of determination (R²) of 0.92 with root mean square error (RMSE) of 2.14 mm/day and mean bias error (MBE) of -0.68 mm/day.

Current R	esearch in	Agricultural	Sciences.	2020.	7(1): 6-14

Method	RMSE	R ²	MBE	% Error
Penman	2.47	0.98	-2.41	34.91
Thornwait	2.14	0.92	-0.68	13.81

The monthly comparison of ETo estimated by Penman and PM ETo method at Lahore weather station indicate that the ETo estimated by Penman ETo method overestimated the PM ETo method by 39.51% as concluded by Hussein [40] as shown in the Figure 2 (a) and Table 3. The difference of variation between Penman ETo method and PM ETo method has coefficient of determination (\mathbb{R}^2) of 0.98 with root mean square.

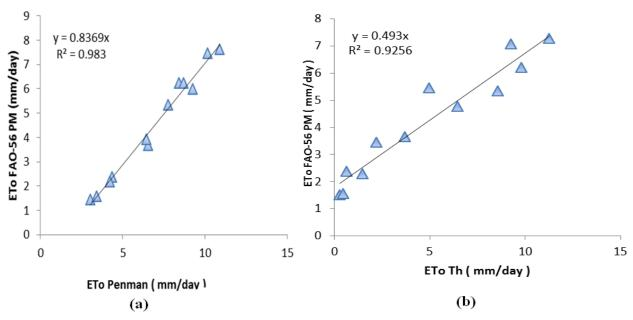


Figure-1. Comparison of ETo by (a) Penman and (b) Thornwait ETo methods with PM ETo method at Faisalabad station.

RMSE of 2.64 mm/day and MBE of -2.58 mm/day at Lahore weather station as shown in Table 3. The Thornwait ETo method indicate underestimation of ETo in first 3 and last months (January, February, March and December) and overestimated ETo in the remaining months of the year by 22.43% as concluded by Trajkovic, et al. [41] as shown in the Figure 2 (b) and in Table 3. The difference of variation between Penman ETo method and PM ETo method has R² of 0.89 with RMSE of 2.36 mm/day and MBE of -1.12 mm/day at Lahore weather station as shown in the Table 3.

Table-3. Statistical analysis of e to calculated by Fennan and Thornwalt E 10 methods compared with FM E 10 method at Lanore station.					
Method	RMSE	R²	MBE	% Error	
Penman	2.64	0.98	-2.58	39.51	

0.89

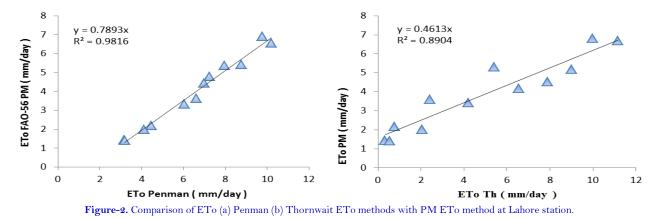
-1.12

2.36

Table-3. Statistical analysis of e to calculated by Penman and Thornwait ETo methods compared with PM ETo method at Lahore station.

Thornwait

22.43



The statistical analysis between Penman ETo method and PM ETo method at Peshawar weather station indicate that Penman ETo method show overestimation of ETo by 30.75% as compared to the PM ETo method as concluded by Lang, et al. [42] as shown in Figure 3 (a) and in Table 4. The difference of variation among Penman ETo method and PM ETo method has R² of 0.99 with RMSE of 2.19 mm/day and MBE of -2.13 mm/day. The mean monthly comparison between Thornwait ETo method and PM ETo method at Peshawar weather station indicate that Thornwait ETo method overestimated in 3 months of summer (June, July and August) and underestimated in the remaining months of the year by 14.54% as concluded by Lakatos, et al. [43] shown in the Figure 3 (B) and Table 4. The variation difference between Thornwait ETo method and PM ETo method has R² of 0.95 with RMSE of 1.16 mm/day and MBE of 0.61 mm/day.

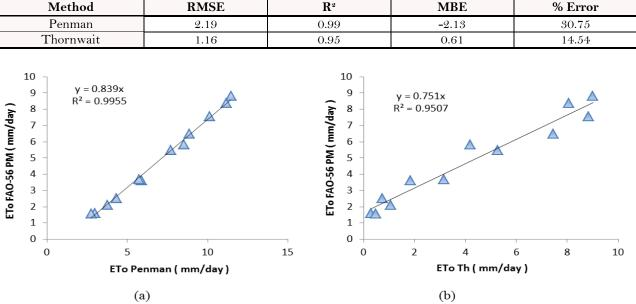


 Table-4. Statistical analysis of ETo calculated by Penman and Thornwait ETo methods compared with PM ETo method at Peshawar station.

Figure-3. Comparison of ETo by (a) Penman (b) Thornwait ETo methods with PM ETo method at Peshawar station.

4. CONCLUSION

This study compared the Penman and Thornwait ETo methods with PM ETo method to estimate ETo in different semi-arid climatic regions. The PM ETo method has been taken as reference ETo method as stated by many researchers including [44, 45]. The statistical results show that the Penman ETo method overestimated PM ETo method for estimation of ETo at all the weather stations (Faisalabad, Lahore and Peshawar) of semi-arid climatic conditions. The Thornwait ETo method underestimated PM ETo method in winter season and overestimated PM ETo method in summer season in semi-arid climatic conditions of Faisalabad, Lahore and

Peshawar weather stations as concluded by Moeletsi, et al. [46]. Overall, Thornwait ETo method gave better estimation ETo than Penman ETo method at all the weather stations.

Funding: This study received no specific financial support. **Competing Interests:** The authors declare that they have no competing interests. **Acknowledgement:** The authors would like to thank Pakistan Metrological Department, Lahore and Peshawar for providing the climatic data records used in this research.

REFERENCES

- [1] Z. A. Chatha, M. Arshad, A. Bakhah, and A. Shakoor, "Statistical analysis for lining the watercourses," *Journal of Agricultural Research*, vol. 53, pp. 109-118, 2015.
- [2] M. Gocić, S. Motamedi, S. Shamshirband, D. Petković, Ch, S., R. Hashim, and M. Arif, "Soft computing approaches for forecasting reference evapotranspiration," *Computers and Electronics in Agriculture*, vol. 113, pp. 164–173, 2015.
- [3] H. R. Fooladmand, "Comparing reference evapotranspiration using actual and estimated sunshine hours in south of Iran," *African Journal of Agricultural Research*, vol. 7, pp. 1164-1169, 2012.
- [4] A. Berti, G. Tardivo, A. Chiaudani, F. Rech, and M. Borin, "Assessing reference evapotranspiration by the Hargreaves method in north-eastern Italy," *Agricultural Water Management*, vol. 140, pp. 20-25, 2014.
- [5] O. Kisi, "Modeling solar radiation of Mediterranean region in Turkey by using fuzzy genetic approach," *Energy*, vol. 64, pp. 429-436, 2014.
- [6] A. Majeed, S. Mehmood, K. Sarwar, G. Nabi, and M. A. Kharal, "Assessment of reference evapotranspiration by the hargreaves method in Southern Punjab Pakistan," *European Journal of Advances in Engineering and Technology*, vol. 4, pp. 64–70, 2017.
- C. Y. Xu and D. Chen, "Comparison of seven models for estimation of evapotranspiration and groundwater recharge using lysimeter measurement data in Germany," *Hydrological Processes: An International Journal*, vol. 19, pp. 3717-3734, 2005. Available at: https://doi.org/10.1002/hyp.5853.
- [8] M. Valipour, "Study of different climatic conditions to assess the role of solar radiation in reference crop evapotranspiration equations," Archives of Agronomy and Soil Science, vol. 61, pp. 679-694, 2015. Available at: https://doi.org/10.1080/03650340.2014.941823.
- [9] A. H. Azhar and B. Perera, "Evaluation of reference evapotranspiration estimation methods under southeast Australian conditions," *Journal of Irrigation and Drainage Engineering*, vol. 137, pp. 268-279, 2011. Available at: https://doi.org/10.1061/(asce)ir.1943-4774.0000297.
- [10] V. J. da Silva, H. d. P. Carvalho, C. R. da Silva, R. d. Camargo, and R. Teodoro, "Performance of different methods of estimating the daily reference evapotranspiration in Uberlandia, MG," *Bioscience Journal*, vol. 27, pp. 95-101, 2011.
- [11] H. Tabari, M. E. Grismer, and S. Trajkovic, "Comparative analysis of 31 reference evapotranspiration methods under humid conditions," *Irrigation Science*, vol. 31, pp. 107-117, 2013. Available at: https://doi.org/10.1007/s00271-011-0295-z.
- [12] K. C. DeJonge, M. Ahmadi, J. C. Ascough II, and K.-D. Kinzli, "Sensitivity analysis of reference evapotranspiration to sensor accuracy," *Computers and Electronics in Agriculture*, vol. 110, pp. 176-186, 2015. Available at: https://doi.org/10.1016/j.compag.2014.11.013.
- [13] M. Hafeez and A. A. Khan, "Assessment of Hargreaves and Blaney-Criddle methods to estimate reference evapotranspiration under coastal conditions," *American Journal of Science, Engineering and Technology*, vol. 3, pp. 65-72, 2018.
- [14] S. Mehdizadeh, H. Saadatnejadgharahassanlou, and J. Behmanesh, "Calibration of hargreaves-samani and priestleytaylor equations in estimating reference evapotranspiration in the Northwest of Iran," Archives of Agronomy and Soil Science, vol. 63, pp. 942-955, 2017. Available at: https://doi.org/10.1080/03650340.2016.1249474.

Current Research in Agricultural Sciences, 2020, 7(1): 6-14

- [15] R. Yoder, L. O. Odhiambo, and W. C. Wright, "Evaluation of methods for estimating daily reference crop evapotranspiration at a site in the humid southeast United States," *Applied Engineering in Agriculture*, vol. 21, pp. 197-202, 2005. Available at: https://doi.org/10.13031/2013.18153.
- [16] T. McMahon, M. Peel, L. Lowe, R. Srikanthan, and T. McVicar, "Estimating actual, potential, reference crop and pan evaporation using standard meteorological data: A pragmatic synthesis," *Hydrology and Earth System Sciences*, vol. 17, pp. 1331-1363, 2013.
- [17] D. Yates and K. Strzepek, "Comparison of models for climate change assessment of river basin runoff," 1994.
- [18] S. Alexandris, R. Stricevic, and S. Petkovic, "Comparative analysis of reference evapotranspiration from the surface of rainfed grass in central Serbia, calculated by six empirical methods against the Penman-Monteith formula," *European Water*, vol. 21, pp. 17-28, 2008.
- [19] N. N. A. Tukimat, S. Harun, and S. Shahid, "Comparison of different methods in estimating potential evapotranspiration at Muda Irrigation Scheme of Malaysia," *Journal of Agriculture and Rural Development in the Tropics* and Subtropics (JARTS), vol. 113, pp. 77-85, 2012.
- [20] M. Tahashildar, P. K. Bora, L. I. Ray, and D. Thakuria, "Comparison of different reference evapotranspiration (ET[^] sub 0[^]) models and determination of crop-coefficients of french bean (Phesiolus vulgaris.) in mid hill region of Meghalaya," *Journal of Agrometeorology*, vol. 19, pp. 233-237, 2017.
- [21] S. Er-Raki, A. Chehbouni, S. Khabba, V. Simonneaux, L. Jarlan, A. Ouldbba, J. Rodriguez, and R. Allen, "Assessment of reference evapotranspiration methods in semi-arid regions: can weather forecast data be used as alternate of ground meteorological parameters?," *Journal of Arid Environments*, vol. 74, pp. 1587-1596, 2010. Available at: https://doi.org/10.1016/j.jaridenv.2010.07.002.
- [22] B. Bois, P. Pieri, C. V. Leeuwen, and J. P. Gaudillere, "Sensitivity analysis of the penman-monteith evapotranspiration formula and comparison of empirical methods used in viticulture soil water balance," in In XIV International GESCO Viticulture Congress, Geisenheim, Germany, 23-27 August, 2005 Groupe d'Etude des Systemes de COnduite de la vigne (GESCO), 2005, pp. 187-193.
- [23] K. Schneider, B. Ketzer, L. Breuer, K. Vaché, C. Bernhofer, and H.-G. Frede, "Evaluation of evapotranspiration methods for model validation in a semi-arid watershed in northern China," *Advances in Geosciences, European Geosciences Union*, vol. 11, pp. 37-42, 2007.
- [24] A. Zarei, S. Zare, and A. Parsamehr, "Comparison of several methods to estimate reference evapotranspiration," *West African Journal of Applied Ecology*, vol. 23, pp. 17-25, 2015.
- [25] L. Turc, "Estimation of irrigation water requirements, potential evapotranspiration: a simple climatic formula evolved up to date," *Annales Agronomiques*, vol. 12, pp. 13-49, 1961.
- [26] H. Blaney and W. Criddle, "Determining water needs from climatological data," USDA Soil Conservation Service. SOS-TP, USA, vol. 3, pp. 8-9, 1950.
- [27] D. A. Haith and L. L. Shoemaker, "Generalized watershed loading functions for stream flow nutrients," JAWRA Journal of the American Water Resources Association, vol. 23, pp. 471-478, 1987.
- C. W. Thornthwaite, "An approach toward a rational classification of climate," *Geographical Review*, vol. 38, pp. 55-94, 1948. Available at: https://doi.org/10.2307/210739.
- [29] C. H. B. Priestley and R. Taylor, "On the assessment of surface heat flux and evaporation using large-scale parameters," *Monthly Weather Review*, vol. 100, pp. 81-92, 1972. Available at: https://doi.org/10.1175/1520-0493(1972)100<0081:otaosh>2.3.co;2.
- [30] R. G. Allen, L. S. Pereira, D. Raes, and M. Smith, "Crop evapotranspiration-Guidelines for computing crop water requirements-FAO Irrigation and drainage paper 56.," *Fao, Rome*, vol. 300, p. D05109, 1998.
- [31] T. P. Q. Le, C. Seidler, M. Kändler, and T. B. N. Tran, "Proposed methods for potential evapotranspiration calculation of the Red River basin (North Vietnam)," *Hydrological Processes*, vol. 26, pp. 2782-2790, 2012. Available at: https://doi.org/10.1002/hyp.8315.

Current Research in Agricultural Sciences, 2020, 7(1): 6-14

- [32] A. R. Niaghi, A. Majnooni-Heris, D. Z. Haghi, and G. Mahtabi, "Evaluate several potential evapotranspiration methods for regional use in Tabriz, Iran," *Journal of Applied Environmental and Biological Sciences*, vol. 3, pp. 31-41, 2013.
- [33] F. Ravelli and P. Rota, *Monthly frequency maps of reference evapotranspiration and crop water deficits in southern italy*. Rome: Irrigation Experimentation Office of the Former Southern Italy Development Agency, 1999.
- S. Irmak, R. Allen, and E. Whitty, "Daily grass and alfalfa-reference evapotranspiration estimates and alfalfa-to-grass evapotranspiration ratios in Florida," *Journal of Irrigation and Drainage Engineering*, vol. 129, pp. 360-370, 2003. Available at: https://doi.org/10.1061/(asce)0733-9437(2003)129:5(360).
- [35] M. Garcia, D. Raes, R. Allen, and C. Herbas, "Dynamics of reference evapotranspiration in the Bolivian highlands (Altiplano)," Agricultural and Forest Meteorology, vol. 125, pp. 67-82, 2004. Available at: https://doi.org/10.1016/j.agrformet.2004.03.005.
- [36] H. L. Penman, "Vegetation and hydrology," Soil Science, vol. 96, pp. 362-366, 1963.
- [37] K. Djaman, A. B. Balde, A. Sow, B. Muller, S. Irmak, M. K. N'Diaye, B. Manneh, Y. D. Moukoumbi, K. Futakuchi, and K. Saito, "Evaluation of sixteen reference evapotranspiration methods under sahelian conditions in the Senegal River Valley," *Journal of Hydrology: Regional studies*, vol. 3, pp. 139-159, 2015.
- [38] A. R. Pereira and W. O. Pruitt, "Adaptation of the Thornthwaite scheme for estimating daily reference evapotranspiration," *Agricultural Water Management*, vol. 66, pp. 251-257, 2004. Available at: https://doi.org/10.1016/j.agwat.2003.11.003.
- [39] S. Trajkovic, M. Gocic, R. Pongracz, J. Bartholy, and M. Milanovic, "Assessment of reference evapotranspiration by regionally calibrated temperature-based equations," *KSCE Journal of Civil Engineering*, vol. 24, pp. 1020-1027, 2020. Available at: https://doi.org/10.1007/s12205-020-1698-2.
- [40] A. S. Hussein, "Grass ET estimates using Penman-type equations in Central Sudan," Journal of Irrigation and Drainage Engineering, vol. 125, pp. 324-329, 1999. Available at: https://doi.org/10.1061/(asce)0733-9437(1999)125:6(324).
- [41] S. Trajkovic, M. Gocic, R. Pongracz, and J. Bartholy, "Adjustment of Thornthwaite equation for estimating evapotranspiration in Vojvodina," *Theoretical and Applied Climatology*, vol. 138, pp. 1231-1240, 2019. Available at: https://doi.org/10.1007/s00704-019-02873-1.
- [42] D. Lang, J. Zheng, J. Shi, F. Liao, X. Ma, W. Wang, X. Chen, and M. Zhang, "A comparative study of potential evapotranspiration estimation by eight methods with FAO Penman–Monteith method in southwestern China," *Water*, vol. 9, pp. 1-18, 2017. Available at: https://doi.org/10.3390/w9100734.
- [43] M. Lakatos, T. Weidinger, L. Hoffmann, Z. Bihari, and Á. Horváth, "Computation of daily Penman–Monteith reference evapotranspiration in the Carpathian Region and comparison with Thornthwaite estimates," *Advances in Science and Research*, vol. 16, pp. 251-259, 2020. Available at: https://doi.org/10.5194/asr-16-251-2020.
- [44] H. Afzaal, A. A. Farooque, F. Abbas, B. Acharya, and T. Esau, "Computation of evapotranspiration with artificial intelligence for precision water resource management," *Applied Sciences*, vol. 10, pp. 1-15, 2020. Available at: https://doi.org/10.3390/app10051621.
- [45] M. Gundalia and M. Dholakia, "Modelling daily reference evapotranspiration in middle South Saurashtra region of India for monsoon season using dominant meteorological variables and the FAO-56 Penman-Monteith method," Int. J. of Sustainable Water & Environmental Systems, vol. 8, pp. 101-108, 2016.
- [46] M. E. Moeletsi, S. Walker, and H. Hamandawana, "Comparison of the hargreaves and samani equation and the Thornthwaite equation for estimating dekadal evapotranspiration in the Free State Province, South Africa," *Physics and Chemistry of the Earth, Parts A/B/C*, vol. 66, pp. 4–15, 2013. Available at: https://doi.org/10.1016/j.pce.2013.08.003.

Views and opinions expressed in this article are the views and opinions of the author(s), Current Research in Agricultural Sciences shall not be responsible or answerable for any loss, damage or liability etc. caused in relation to/arising out of the use of the content.